















Contents

WASWAC Special Publication VIII: Global Degra- dation of Soil and Water ResourcesRegional As- sessment and Strategies	2-6
Measuring soil health easily and reliably	7-9
Define and assess drought, the herculean chal- lenge	10-13
Updated submission data of ISWCR in October 2021	14
Contents of Issue 4, 2021 for ISWCR	15-17
Contents of Issue 6, 2021 for IJSR	18-19

The Secretariat of WASWAC No. 20 Chegongzhuang Road West Beijing 100048 P. R. China www.waswac.org.cn Tel: +86-10-68786579 Fax: +86-10-68411174 Email: waswac@vip.163.com waswac@foxmail.com Editors: Ying Zhao Pengfei Du


WORLD ASSOCIATION OF SOIL AND WATER CONSERVATION

WASWAC Special Publication VIII: Global Degradation of Soil and Water Resources--Regional Assessment and Strategies

As the eighth special publication of WASWAC, following The USLE Story (I), Carbon Trading, Agricultural and Poverty (II), No-Till Farming Systems (III), Soil and Water Assessment Tool (SWAT) Global Applications (IV), Conservation Agriculture (V), Vegetable Agroforestry (VI), Our Gift to the Earth (VII), Global Degradation of Soil and Water Resources that organized by the association, jointly compiled by scientists of soil and Water conservation around the world, was officially published by Science Press and Springer, under the financial support of China Book International. Supports also from International Research and Training Center on Erosion and Sedimentation and Institute of Soil and Water Conservation, NWAFU & CAS/MWR. The purpose of the book is to address the lack of recent state-of-the art and state-of-the-science documentation of

global degradation issues by focusing on soil and water conservation at global scale.

Degradation of soil and water resources is a serious environmental problem that will threaten the socioeconomic wellbeing of the majority of global population in future. The book examines the current situation of land degradation in multiple regions of the world and offers alternative approaches to solve the problems through sharing advanced technologies and lessons learned. It provides comprehensive assessment on characteristics, level and effect of degradation in different regions.



WASWAC has been committed to the worldwide

promotion and dissemination of soil and water conservation science and technology, and has published a series of relevant books, providing a platform for researchers and practitioners to share knowledge and experience. WASWAC will continue to publish more books in the future to promote the development of international soil and water conservation.

Introduction of Editors-in-Chief

Rui Li is a Professor at the Institute of Soil and Water Conservation (ISWC), Chinese Academy of Sciences and Ministry of Water Resources, and ISWC of Northwest A&F University. Address: Xinong Road 26, Yangling, Shaanxi Province, China. Email address: lirui@ms.iswc.ac.cn. He is the current president of the World Association of Soil and Water Conservation (WASWAC). He specializes in land resources evaluation, land use planning, monitoring soil and water degradation via remote sensing and GIS technologies. His principal research focuses on soil erosion and conservation at regional and global scales. He has coordinated and participated in more than 30 research projects relating to soil and water conservation. He has published over 120 articles in professional journals and published 12 books as principal editor or co-editor. He has received a number of awards because of his contributions to soil and water conservation research and management.

Ted L. Napier is an Emeritus Professor of Environmental Studies at The Ohio State University, Columbus, Ohio. Home address: 7326 St. Rte. 19, unit 2902, Mt. Gilead, OH 43338. E-mail address: napier.2@osu.edu. Telephone number: 614-284-2277. Dr. Napier has been a faculty member of The Ohio State University for 49 years. He has published articles extensively in domestic and international journals and is the author or co-author of several books focusing on the adoption of soil and water conservation production systems at the farm level. His research has been cited many times by peers in the field. Research Gate has identified approximately 1000 citations of the incomplete list of his publications listed with their organization. Ted has presented papers, consulted professionals/agencies, and conducted research in over 55 countries. He has been recognized numerous times by various professional groups for his contributions to the field of soil and water conservation.

Samir A. El-Swaify, Emeritus Professor and Founding Chair, Department of Natural Resources and Environmental Management, University of Hawaii, Honolulu Hawaii. Email address: elswaify@ hawaii.edu. Telephone: 808-956-7530. Professor El-Swaify holds a B.S. in Agricultural Science from the University of Alexandria, Egypt and a Ph.D. in Soil Science from the University of California at Davis. He has been a faculty member at the University of Hawaii for over 51 years. During his career, Professor El Swaify has produced over 150 publications focusing on soil science and broader natural resource conservation issues. He has been recognized by several professional organizations for his many contributions to the field of soil and water conservation especially in tropical environments. He has contributed to the formation and functioning of many soil and water conservation groups in multiple regions of the planet.

Mohamed Sabir is a professor of Soil and Water Conservation in the National School of Forest Engineering, Ministry of Agriculture. Mailing address: ENFI,BP 511,11 015, Tabriquet, Sale, Morocco. Email address:miloudsaadia@hotmail.com. Professor Sabir holds a Ph.D. in Soil and Water Conservation. His research has been focused on watershed management and agroforestry. He has published articles extensively on the impacts of grazing on arid lands and the impact of land use on soils and erosion. He has examined the role of land husbandry on Mediterranean mountains of Morocco. Professor Sabir has contributed to several regional and global professional organizations focusing on soil and water conservation issues.

Eduardo Rienzi, Professor of Management and Conservation, University of Buenos Aires. Home address while in the USA: 1101 Beaumont Center, apartment number 15303, Lexington Kentucky 40513. Email address: Rienzi@agro.uba.ar. Eduardo Rienzi has been a faculty member of the University of Buenos Aires for 26 years. He is a soil scientist with extensive training in agronomic engineering. He is a former extension educator working as an agronomy agent among farmers located in Cordoba province in Argentina. He has published 52 papers in journals and in proceeding of professional meetings. Dr. Rienzi developed extensive skills in GIS modelling during a postdoctoral appointment within the Precision Agriculture Laboratory at the University of Kentucky. He is presently offering two graduate level courses in spatial analyses at the University of Buenos Aires.

Contents

Preface

Volume 1 Introduction—Overview of global soil and water stress

Chapter 1	Probabilistic Land Use Allocation in the Global Soil Erosion Modelling	3
Chapter 2	Soil Erosion and Its Impacts on Greenhouse Gases	11
Chapter 3	Assessing Multiple, Concurrent and Interactive Land and Soil Degradation Processes	21

Volume 2 African Region

Chapter 4	Agricultural Soil and Water Conservation Issues in East Africa
Chapter 5	Institutional and Technical Efforts for the Soil and Water Conservation in North Africa
Chapter 6	Sustainable Use of Soil and Water Resources to Combat Degradation

Volume 3 American Region

Chapter 7	ter 7 Long-term Effects of Different Agricultural Soil Use and Management Systems on Soil			
	Degradation in Uruguay	91		
Chapter 8	Assessment of the Utility of the Diffusion Model for Facilitating Adoption of Soil and Water			
	Conservation Production Systems in North America	112		
Chapter 9	Eight Decades of USDA Soil and Water Conservation Policies and Programs	132		
Chapter 10	Market Approaches for Addressing Soil and Water Resources Problems	147		
Chapter 11	Desertification in Argentina: the Causes and Effects on Human Beings	162		

Volume 4 Asian Region

Chapter 12	Characterization of Soil and Water Resources in Yemen	185
Chapter 13	Soil Erosion Environment Background and Its Spatial Distribution in China	208
Chapter 14	Water Erosion and Its Control in China	226
Chapter 15	Aeolian Desertification Status and Its Control in China	240
Chapter 16	The Landslide/Debris Flow and Control Technology in China	267
Chapter 17	Soil and Water Conservation Policies Change in the Yellow River Basin, China	293
Chapter 18	Degradation Hazards and Conservation Approaches for Hillslope Farming in Taiwan, China \cdots	310

· iii ·

Clobal Dogr	adation of Soil and Water Resources	
Giobal Degi		
Chapter 19	Soil Conservation Practices and Efforts Made to Combat Desertification in the United Arab	
	Emirates 3	325
Chapter 20	Land Degradation in Iran	342
	Volume 5 European Region	
Chapter 21	Soil Erosion in Europe: From Policy Developments to Models, Indicators and New Research	
	Challenges	381
Chapter 22	Soil Protection Policies in the European Union	401
Chapter 23	Soil Conservation Programmes and Policies in England and Wales	420
Chapter 24	Integrating Soil, Water and Biodiversity Policies: A Case Study from Scotland	438
Chapter 25	Soil Erosion and Flooding in Bulgaria-Risk Assessment and Prevention Measures	459
Chapter 26	Natural and Socio-Economic Effects of Erosion and Its Control in Serbia	478
Chapter 27	Erosion Control and Torrential Flood Management by Checking Dam Construction in Serbia	497
Chapter 28	Soil Erosion and Torrent Control in Western Balkan Countries	510
Chapter 29	Identification of Soil Resources Problems in European Russia	537
Chapter 30	The second	
Chapter 50	and Areal Distribution	566
Chapter 31	Ecological Consequences of Soil Degradation and Water Pollution in the Asian Part of Russia	
Chapter 51	(Siberia)	594
Chapter 32	The second secon	617
	Volume 6 Australian Region	

Volume 6 Australi

Chapter 33	Issues and Challenges in the Rehabilitation and Sustainable Use of Highly Disturbed Lands			
	Associated with Mining Activities in Australia	625		
Chapter 34	Issues and Challenges in the Sustainable Use of Soil and Water Resources in Australian			
	Agricultural Lands	639		

Measuring soil health easily and reliably

Healthy soils are a precious resource. They are vital for protecting ecosystems, maintaining water quality, producing crops, and mitigating climate change.

There are numerous indicators to measure soil health. However, these indicators don't always provide consistent results. In a new study, researchers report evaluating a rapid and inexpensive indicator of soil health, especially for dryland farming.

This study was recently published in the Soil Science Society of America Journal, a publica-

by Adityarup "Rup" Chakravorty

tion of the Soil Science Society of America. The researchers measured bursts of carbon dioxide gas emitted when dried soil samples are rewetted. These bursts of carbon dioxide – called carbon dioxide flush – are an indicator of soil microbial activity.

"Measuring carbon dioxide flush is simple and inexpensive," says Upendra Sainju, lead author of the study. "We also found that carbon dioxide flush is related to several soil properties and long-term crop yields."

Sainju believes carbon dioxide flush can be



A view of the experimental site in dryland farming in eastern Montana where soil samples were collected to measure carbon dioxide flush. The research team determined that the easier and faster method of measuring carbon dioxide flush also resulted in a more reliable and useful indicator of soil health. Credit: Daniel Liptzin

used to measure soil health and relate crop yields reliably. Currently, this method is evaluating to estimate dryland crop yields in arid and semiarid regions.

There are several advantages to using carbon dioxide flush as an indicator of soil health. For one, no chemicals are needed. Researchers can measure carbon dioxide flush from soil samples using devices called infrared analyzers.

"Not needing chemicals means carbon dioxide flush can easily be used to measure soil health directly from the field," says Sainju. "No chemicals being used also makes this process quick and economical."

That's important because several existing ways to measure soil health can be expensive and take a long time to analyze. Also, "they provide mixed results when measuring soil health," says Sainju. Having a single reliable measure of soil health will help farmers, ecologists, policy makers and various other stakeholders to evaluate the sustainability of agroecosystems for crop production, according to Sainju.

In addition to measuring soil health, measuring carbon dioxide flush can also help farmers reduce nitrogen fertilizer use. "We can use carbon dioxide flush to estimate how much nitrogen will be available from the soil to crops during a growing season," says Sainju. That means farmers can be strategic with fertilizer use. That can lead to lower costs of farming while enhancing environmental benefits.



Measurement of carbon dioxide flush in one-day incubation following rewetting of dry soil in a glass jar. The carbon dioxide flush is absorbed by an infrared analyzer attached to the cover of the jar (inset, upper left) and read in a laptop computer downloaded with the appropriate software. Credit: Upendra Sainju



Soil sample, water, container, glass jar, and cover with the infrared analyzer used to measure the carbon dioxide flush. After wetting the soil sample, it will be placed in the mason jar for one day. A carbon dioxide detector is under the lid, and information will be fed into a computer for data collection. Credit: Upendra Sainju

To test carbon dioxide flush as a soil health indicator, the researchers collected soil samples from two dryland study sites, both in northeastern Montana. For each soil sample, Sainju and colleagues measured carbon dioxide flush in two different ways.

One was the traditional way – add water to air -dried soil samples and let them sit for four days. Then the researchers used chemicals to measure carbon dioxide flush.

They also tested a faster method; one where the wetted soils sat for just one day. Then, the researchers used an infrared gas analyzer to detect the carbon dioxide flush from the samples.

These two methods yielded slightly different carbon dioxide flush results.

So, Sainju and colleagues tested a whole lot of soil properties – physical, chemical, and biological – and matched them with the two sets of carbon dioxide flush results. "Our results showed that the one-day results were better related to soil properties and crop yields than the four-day incubations," says Sainju. That meant the easier and faster method of measuring carbon dioxide flush also resulted in a more reliable, inexpensive, and useful indicator of soil health.

Sainju and colleagues plan to test this method in short-term experiments under dryland and irrigated cropping systems next. They will also expand testing the method in various soil and climatic conditions in different regions of the country.

Testing of carbon dioxide flush as a predictor of long-term mean crop yields is especially important, according to the study authors. That's because non-soil factors – such as droughts and floods, or pests – can affect crop production dramatically in some years. In the meantime, "measuring carbon dioxide flush provides soil health results that are accurate and reliable," says Sainju.

Source: <u>https://www.soils.org/news/science</u> <u>-news/measuring-soil-health-easily-and-</u> <u>reliably/</u>

Define and assess drought, the herculean challenge

by Joana Parente



The drying out of the soil in the wadis of the Dead Sea Valley. Credit: Stefan Schmitt (distributed via imaggeo.egu.eu)

The frequency and intensity of drought periods have increased since the 1950s over most land areas [1]. In fact, between 1998 and 2017, drought was the sixth natural hazard associated with disasters (4.8% of the total number of disasters) but the second in terms of the total number of affected people (33% of the total number of affected people), causing more than 21,000 deaths [2]. For example, in 1992, an intense and prolonged drought devastated a region of more than 800 million hectares in Africa and directly affected the lives of 20 million people [3]. Also, wide-spread drought in south-east Australia (1997–2009) has affected New Zealand direct and off-farm output of about NZ\$3.6 billion [4]. In Europe, the joint impacts of drought and forest fires of 2003 exceed 13 billion \in [5].

Over the 21st century, scientists have forecasted with high confidence that the total land area subject to increasing drought frequency, and severity will expand [4]. Future aridification in the Mediterranean, southwestern South America, and western North America will far exceed the magnitude of change seen in the last millennium [4]. Figure 1 shows the different impacts of different extreme weather events in Europe, which is becoming more vulnerable to the rise of sea level and the occurrence of more extreme weather events due to climate change [6]. Such impacts will be worse in some regions than in others. In particular, droughts are increasing in frequency and intensity in the Mediterranean area [6]. This increase might be due to weather conditions being strongly influenced by:

(i) position and magnitude of the Azores anticyclone,

(ii) the moderating effect of the Atlantic Ocean and,

(iii) the influence of the Mediterranean Sea and North Africa.

When developing drought risk prevention, mitigation, and preparation measures, it is thus important to address one or more components of risk, which is commonly defined as the product of hazard, exposure, and vulnerability [8]. In this regard, it is important to refer to an accurate definition of "drought". Contextually, it is essential to define the different types of drought impacts [8, 9]. With this in mind, I will guide you through an overview of the several definitions of drought types. We will look at the most common indices adopted to assess drought hazard, how to assess them, and a detailed list of the most important drought impacts.

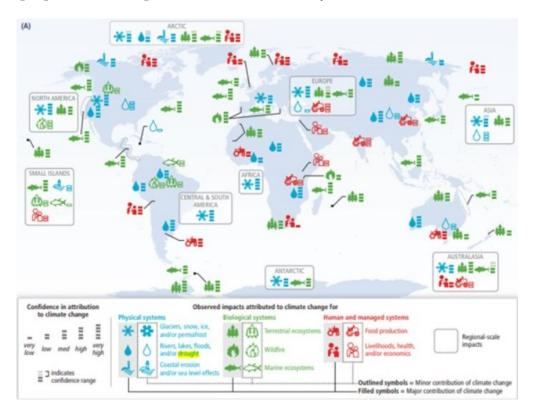
Drought risk assessment

Drought models have the main aim to predict/assess drought impacts. Usually, this is done by computing (i) drought hazard, which comprises the probability of a drought occurring in an area in a certain period [8] and causing loss of life or other health impacts, as well as damage and loss to property, infrastrucand ture, ecosystems, resources [4]. (ii) Drought vulnerability that highlights the expected lowest or highest drought sensitivity areas [4]. And (iii) drought risk, which is the potential drought consequences where something of value is at stake and the outcome is uncertain [4]. In other words, most of the existing models employ qualitative or semiquantitative methods that allow us to estimate the number of people or livestock exposed to droughts and predict when and where drought will occur [11]. These methods use drought indicators and indices found in the Handbook of Drought Indicators and Indices [9] and also in an online catalogue of the existing drought hazard and risk tools: https://www.droughtcatalogue.com/.

Drought impact and adaptation

As a climate hazard, drought can impact multiple sectors of essential services to society, the environment, and the economy. In fact, drought impact can be seen as a consequence or a symptom of the vulnerability of drought occurrence on the human and economic activities and on the environment [9]. For example, when a drought occurs, water quantity and quality are likely to be affected and compromised, which might mean less water volume for human consumption and more costly and difficult water treatment [10]. Several other drought impacts are described in Table 1. With this in mind, you can understand how extremely crucial it is to model and know such impacts to support the decision of the adaptation strategies.

In recent decades, the impacts from recent climate-related extremes (Figure 2), such as droughts and wildfires, have revealed significant vulnerability and exposure of some ecosystems and many human systems to current climate variability [4]. Such impacts are consistent with a significant lack of preparedness for present climate variability in all countries [4].




Global patterns of impacts in recent decades attributed to climate change. Impacts are shown at a range of geographic scales. Symbols indicate categories of attributed impacts, the relative contribution of climate change (major or minor) to the observed impact, and confidence in attribution. Adapted from [4].

History shows that people and societies have adapted to climate, climate variability, and extremes, with varying degrees of success. Adaptation answers are becoming part of engineered and technological options, often integrated within existing planning processes, such as disaster risk management and water management [4]. For example, adjustments in technologies and in-

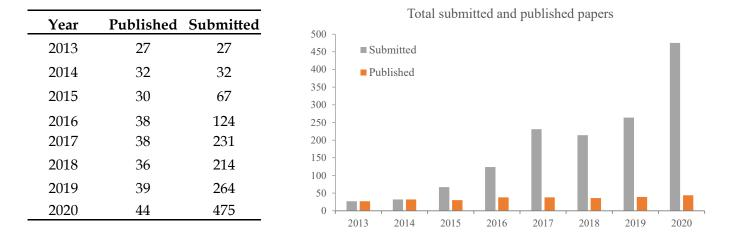
frastructure and ecosystem-based approaches are part of African national governments' adaptation plans and policies [4]. The agricultural sector is changing in Central and South America, and resilient crop varieties and climate forecasts have been adopted [4]. Policy instruments and binding technical guidance publications have been made at the European Union level. One example is the Water Framework Directive and the Drought Management Plan Report Including Agricultural, Drought Indicators and Climate Change Aspects [10]. Also, the European Climate Adaptation Platform Climate-ADAPT was created. Users can access information from the platform on the current and future vulnerability of regions and sectors or on tools that support adaptation planning. Finally, individual countries have been taking their measures. For example, in Portugal, several counties have been united with research institutions and other organizations, to develop Municipal Climate Change Adaptation Strategies. This useful information can be accessed and adapted from the individual person to a government institution. If you made till here, you might now understand better how drought works and the challenges they pose to our society. Research and policies are working in the right direction, but we still need to improve water management in water-scarce areas and develop drought early warning and prediction systems, which may help to reduce its impacts and harms on food production.

Post edited by Giulia Roder, Valeria Cigala and Gabriele Amato.



Find more about the reference and details: <u>https://blogs.egu.eu/divisions/nh/2021/11/29/define-and-assess-drought-the-herculean-challenge/</u>

Updated submission data of ISWCR in October 2021



Annual Volume of Submissions and Publishing since 2013

Monthly Submissions & Acceptance in the current year (2021)

			Submitted and accepted in 2021		
Month	Submitted	Accepted	Submitted Accepted		
1	47	8			
2	50	2	⁷⁰		
3	66	6	60 - 500		
4	57	13	50 -		
5	54	4	40 -		
6	53	8	30 -		
7	55	5	- 200		
8	48	4	20 -		
9	52	6	10 - 100		
10	49	4			
			1 2 3 4 5 6 7 8 9 10		

The International Soil and Water Conservation Research (ISWCR), initiated in June 2013, is a quarterly academic journal in English and publishes in Science Direct of Elsevier with open access globally. Since initiation, ISWCR has developed rapidly and established a good reputation in both international academia and publishing industry. It was indexed by Chinese Science Citation Database (CSCD) in April 2015, covered by SCOPUS in January 2017, and was indexed by Emerging Sources Citation Index (ESCI) of Clarivate Analytics in October 2017. In July 2019, ISWCR was officially indexed by SCIE. The Impact factor of ISWCR is 3.770 in 2019, and **6.027 in 2020.**

Contents of Issue 4, 2021 for ISWCR

In Memoriam: Dr. John M. Laflen Dennis C. Flanagan, Richard M. Cruse, James L. Baker, Paige Chyu Pages 485-489 https://www.sciencedirect.com/science/article/pii/S2095633921000691

Multi-criteria decision making methods to address rural land allocation problems: A systematic review Sintayehu Legesse Gebre, Dirk Cattrysse, Esayas Alemayehu, Jos Van Orshoven Pages 490-501 <u>https://www.sciencedirect.com/science/article/pii/S2095633921000393</u>

Contribution of phytoecological data to spatialize soil erosion: Application of the RUSLE model in the Algerian atlas

Lynda Boussadia-Omari, Sylvain Ouillon, Aziz Hirche, Mustapha Salamani, ... Dalila Nedjraoui Pages 502-519

https://www.sciencedirect.com/science/article/pii/S2095633921000514

Comparing surface erosion processes in four soils from the Loess Plateau under extreme rainfall events

Liying Sun, John L. Zhou, Qiangguo Cai, Suxia Liu, Jingan Xiao Pages 520-531 https://www.sciencedirect.com/science/article/pii/S209563392100068X

Human and climatic drivers of land and water use from 1997 to 2019 in Tarim River basin,

China

Wenwen Li, Fan Huang, Fengzhi Shi, Xiaorong Wei, ... Xiaoning Zhao

Pages 532-543

https://www.sciencedirect.com/science/article/pii/S2095633921000472

Effects of land management practices and land cover types on soil loss and crop productivity in Ethiopia: A review Gizaw Desta, Lulseged Tamene, Wuletawu Abera, Tilahun Amede, Anthony Whitbread Pages 544-554 https://www.sciencedirect.com/science/article/pii/S2095633921000423 Impacts of different surface features on soil detachment in the subtropical region Qianhong Ma, Keli Zhang, Zihao Cao, Zhicheng Yang, ... Zaike Gu

Pages 555-565

https://www.sciencedirect.com/science/article/pii/S2095633921000356

Spatial optimization of soil and water conservation practices using coupled SWAT model and evolutionary algorithm Farzaeh Naseri, Mahmood Azari, Mohammad Taghi Dastorani Pages 566-577 https://www.sciencedirect.com/science/article/pii/S2095633921000368

Evolution of river course and morphometric features of the River Ganga: A case study of up and downstream of Farakka Barrage

Md Nawaj Sarif, Lubna Siddiqui, Md Safikul Islam, Neha Parveen, Monojit Saha Pages 578-590 <u>https://www.sciencedirect.com/science/article/pii/S2095633921000162</u>

Ecological intensification of cropping systems enhances soil functions, mitigates soil erosion, and promotes crop resilience to dry spells in the Brazilian Cerrado Lucas de Castro Moreira da Silva, Junior Cesar Avanzi, Devison Souza Peixoto, Marina Neves Merlo, ... Bruno Montoani Silva Pages 591-604 https://www.sciencedirect.com/science/article/pii/S2095633921000666

Investigation of environmental and land use impacts in forested permafrost headwaters of the Selenga-Baikal river system, Mongolia - Effects on discharge, water quality and macroinverte-

brate diversity

Martin Pfeiffer, Georg Küstner, Erdenetsetseg Erdenesukh, Wolf von Tümpling, Jürgen Hofmann Pages 605-619

https://www.sciencedirect.com/science/article/pii/S2095633921000629

Soil organic carbon stock and fractional distribution across central-south China

Rubing Zeng, Yujie Wei, Jianjia Huang, Xin Chen, Chongfa Cai Pages 620-630 <u>https://www.sciencedirect.com/science/article/pii/S2095633921000381</u>

Invasion of Prosopis juliflora and its effects on soil physicochemical properties in Afar region, Northeast Ethiopia


Wakshum Shiferaw, Sebsebe Demissew, Tamrat Bekele, Ermias Aynekulu, Wolfgang Pitroff Pages 631-638

https://www.sciencedirect.com/science/article/pii/S209563392100037X

Microbiome analysis reveals soil microbial community alteration with the effect of animal excretion contamination and altitude in Tibetan Plateau of China

Aoyun Li, Yaping Wang, Yajing Wang, Hailong Dong, ... Hui Zhang Pages 639-648

https://www.sciencedirect.com/science/article/pii/S2095633921000459



Contents of Issue 6, 2021 for IJSR

Papers Published in the *International Journal of Sediment Research* Volume 36, No. 6, 2021 Pages 687-770 (December 2021)

Preface

Kim Dan Nguyen, Sylvain Guillou, Hitoshi Tanaka, Damien Pham-Van-Bang Pages iii-vi

Use of Large-Eddy Simulation for the bed shear stress estimation over a dune Adrien Bourgoin, Sylvain S. Guillou, Jérôme Thiébot, Riadh Ata Pages 687-695

Impact of the blockage ratio on the transport of sediment in the presence of a hydrokinetic turbine: Numerical modeling of the interaction sediment and turbine Fatima Khaled, Sylvain Guillou, Yann Méar, Ferhat Hadri Pages 696-710

3D numerical simulation of seagrass movement under waves and currents with GPUSPH Anne-Eléonore Paquier, Thibault Oudart, Caroline Le Bouteiller, Samuel Meulé, ... Robert A. Dalrymple Pages 711-722


Numerical modeling of bedload and suspended load contributions to morphological evolution of the Seine Estuary (France) Baptiste Mengual, Pierre Le Hir, Aurélie Rivier, Matthieu Caillaud, Florent Grasso Pages 723-735

Two-dimensional modeling of fine sediment transport with mixed sediment and consolidation: Application to the Gironde Estuary, France Sylvain Orseau, Nicolas Huybrechts, Pablo Tassi, Damien Pham Van Bang, Fabrice Klein Pages 736-746

Key drivers of changes in the sediment loads of Chinese rivers discharging to the oceans Cheng Liu, Yun He, Zhongwu Li, Jia Chen, Zhijing Li Pages 747-755

Modeling of climate change impacts on Lake Burullus, coastal lagoon (Egypt)

A. Shalby, M. Elshemy, B.A. Zeidan Pages 756-769





WASWAC Advisory Committee

Chi-hua Huang (USA)

James Owino (Kenya)

Machito Mihara (Japan)

Rosa M. Poch (Spain)

William Critchley (UK)

The Secretariat of WASWAC No. 20 Chegongzhuang Road West, Beijing 100048, P. R. China Tel: +86-10-68786579 Fax: +86-10-68411174 Email: <u>waswac@vip.163.com</u> WASWAC Website: <u>www.waswac.org.cn</u>

Des E. Walling (UK) Jean Poesen (Belgium) Martin Haigh (UK) Samir El-Swaify (USA) Winfried Blum (Austria) Hans Hurni (Switzerland) Dingqiang Li (China) Rattan Lal (USA) Samran Sombatpanit (Thailand)

WASWAC Council Members

Annie Melinda Paz-Alberto (Philippines)	Bořivoj Šarapatka (Czech)
Chinapatana Sukvibool (Thailand)	Clemencia Licona Manzur (Mexico)
Don Reicosky (USA)	Duihu Ning (China)
Fenli Zheng (China)	Franco Obando (Colombia)
Ian Hannam (Australia)	Ildefonso Pla Sentís (Spain)
Jorge A. Delgado (USA)	José Luis Rubio (Spain)
Kingshuk Roy (Japan)	Laura Bertha Reyes Sanchez (Mexico)
Mark Nearing (USA)	Mike Fullen (UK)
Moshood Tijani (Nigeria)	Panos Panagos (Greece)
Rachid Mrabet (Morocco)	Roberto Peiretti (Argentina)
Sanjay Arora (India)	Sergey R. Chalov (Russia)
Seyed Hamidreza Sadeghi (Iran)	Shabbir Shahid (Kuwait)
Surinder Singh Kukal (India)	Syaiful Anwar (Indonesia)
Tingwu Lei (China)	Valentin Golosov (Russia)
Wanwisa.Pansak (Thailand)	Wencong Zhang (China)
Zachary Gichuru Mainuri (Kenya)	
	Chinapatana Sukvibool (Thailand) Don Reicosky (USA) Fenli Zheng (China) Ian Hannam (Australia) Jorge A. Delgado (USA) Kingshuk Roy (Japan) Mark Nearing (USA) Moshood Tijani (Nigeria) Rachid Mrabet (Morocco) Sanjay Arora (India) Seyed Hamidreza Sadeghi (Iran) Surinder Singh Kukal (India) Tingwu Lei (China) Wanwisa.Pansak (Thailand)

(Names are arranged in alphabetical order)